
Key to landscape features



PLEASE FOLLOW THE COUNTRYSIDE CODE:

- Be safe plan ahead and follow any signs
- Leave gates and property as you find them
- Protect plants and animals and take your litter home
- Keep dogs under close control
- Consider other people

The information in this publication was, so far as known, correct at the time of publication. The publishers accept no responsibility for any errors, omissions or changes in the information given.

ROUTE FINDING

You will need a basic understanding of maps and the ability to follow them. The walks can be followed in either direction, but if you go in the same way as the arrows, you won't have to turn the map around to fit the landscape.

TIME

Allow about 4-5 hours for the full distance, but add on time for refreshments, visiting nature reserves, etc.

MAPS

OS Explorer sheet 209 Cambridge.

REFRESHMENTS

Pubs and shops at Fulbourn, wide range of pubs, shops and eating places in Cambridge.

USEFUL INFORMATION

National Rail Enquiries www.nationalrail.co.uk 08457 48 49 50

Traveline www.traveline.info 0871 200 22 33 Wandlebury: Cambridge Past, Present and Future

www.cambridgeppf.org tel 01223 243830 Magog Down: www.magogtrust.org.uk

WALKS IN THIS SERIES

- 1 Ipswich to Needham Market
- 2 Needham Market to Stowmarket
- 3 Stowmarket to Elmswell
- 4 Flmswell to Thurston
- 5 Thurston to Bury St Edmunds
- 6 Kennett to Bury St Edmunds
- 7 Kennett to Newmarket
- 8 Newmarket to Dullingham
- 9 Dullingham to Fulbourn
- 10 Fulbourn to Cambridge
- 11 Newmarket to Soham
- 12 Soham to Ely
- 13 Dullingham to Kennett

MARPA works to promote and protect services on the lpswich to Cambridge/Peterborough rail route. Contact: The Secretary, 51 High Street, Cheveley, Newmarket,CB8 9DQ.

email: secretary@marpa.org.uk

MARPA is affiliated to the campaigning group **railfuture** www. railfuture.org.uk

Ramblers' Association Protects rights of way and defends the beauty of the countryside. Active local groups are based in all the towns along the mid-Anglia line and welcome new members. www.ramblers.org.uk 020 7339 8500

Published 2012 by the Mid Anglia Rail Passengers' Association (MARPA) in conjunction with Suffolk Area of the Ramblers' Association.





FULBOURN to CAMBRIDGE

81/2 miles - 4-5 hours



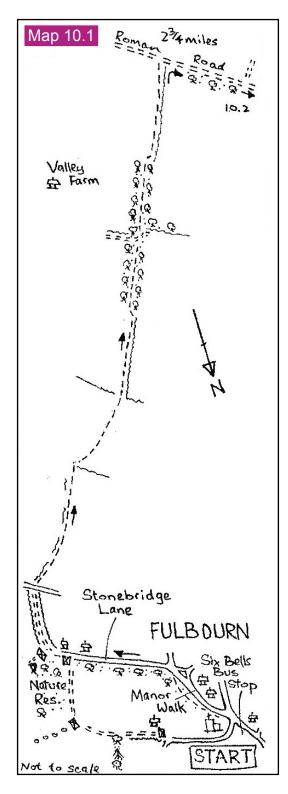
ALONG THE ROMAN ROAD

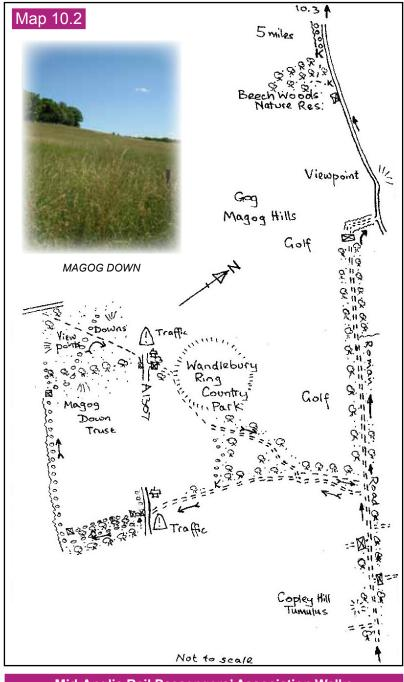
Paths across rolling chalky fields lead to the Roman Road, a popular walk enjoyed by generations of Cambridge people. A deviation (extra 3½ miles in total; arrow with v tail on map) can be made to Magog Downs, from where there are superb viewpoints, returning to the Roman Road via Wandlebury Country Park. Within the Iron Age ramparts the stable block houses the grave of the famous Godolphin Arabian racehorse. Beyond the Beechwoods nature reserve a pleasant permissive path runs between hedges at the side of Wort's Causeway. Frequent buses from Addenbrooke's hospital direct to the railway station can be used to shorten the walk by 2¾ miles.

Fulbourn railway station is long gone, but the starting point can be easily reached by using buses Citi 1/3 from Cambridge railway station.

Mid-Anglia Rail Passengers'Association Walks

Selected by Roger Wolfe, Ramblers' Association volunteer





Mid-Anglia Rail Passengers' Association Walks

FULBOURN to CAMBRIDGE

8½ miles - 4-5 hours

WWW.marpa.org.uk

