

# MARPA AGM: Network Rail Update

OFFICIAL

Charles Baker, Senior Public Affairs Manager – Anglia route

# NetworkRail

- Performance overview
- Impact of hot weather
- Ely Area Capacity Enhancement (EACE)

OFFICIAL

- Cambridge South
- Cambridge re-signalling project
- Other upcoming work and closures

#### **Performance overview**



• Last financial year Anglia was the best performing Route in the country. Almost 94% of trains arrived within three minutes of booked time.

OFFICIAL

• Generally good performance despite hot weather and industrial action.


lpswich to Peterborough	ОТ3%
2021/22	83.0%
22/23 to P6	73.4%

lpswich to Cambridge	ОТ3%
2021/22	95.1%
22/23 to P6	93.9%



# Impact of hot weather

- Track temperatures are 20c higher than air, so 40c = 60c on track
- Track stress tested up to 50c some buckling incidents, e.g. Watlington (right)
- Temporary speed restrictions on Fen Line and Southminster branch while we repair track
- We've launched a Climate Resilience Task Force





OFFICIAL

# Ely Area Capacity Enhancement (EACE)

- Proposals to remodel the track layout at Ely North junction
- Options for level crossings at Queen Adelaide, Stonea, Burgess Drove (Waterbeach) and Wells Engine foot crossing.
- Proposals to upgrade another 15 level crossings across the wider area
- Increasing capacity through Ely additional freight trains travelling as far as the Midlands, North and Scotland



# Ely Area Capacity Enhancement (EACE)

1 x London – King's Lynn

• 1 x Norwich – Liverpool

1 x Norwich – Stansted

(off peak only)

FREIGHT

• 1 x Birmingham – Stansted

• 0.5 x Ipswich – Peterborough

1 x Felixstowe – West Midlands

• 1 x flexible freight service

PASSENGER

Current (2019 baseline)

services via Ely per hour:



PASSENGER

- 2 x London King's Lynn
- 1 x Norwich Liverpool
- 1 x Birmingham Stansted
- 1 x Ipswich Peterborough
- 1 x Norwich Stansted (off peak only) or Cambridge (peak only)
- TBC\*\*

#### FREIGHT

- 2 x Felixstowe West Midlands
- 1 x flexible freight service

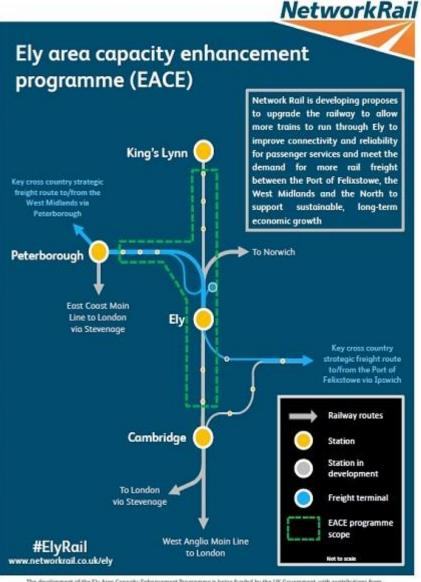
\*Services are subject to change.

\*\*Capacity for an additional service as yet unconfirmed.



# Ely Area Capacity Enhancement (EACE)

- Outline business case submitted March 2022
- We need approval of funding for government to move to next stages (further design and delivery)
- BCR of 4.89



The development of the Ely Area Capacity Enhancement Programme is being funded by the UK Government, with contributions from Combridgeshire County Council, the Cambridgeshire & Peterborough Combined Authority. New Anglia LEP and the Strategic Freight Network

Funded by

nt Cambridgeshire County Council



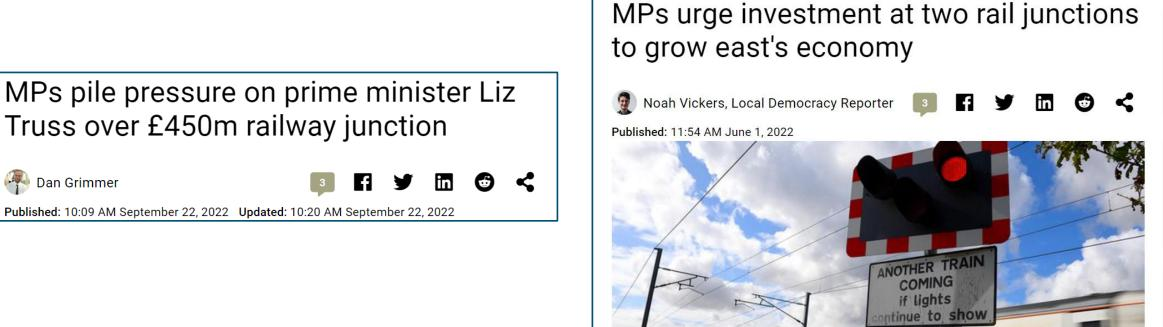
NEWANGLIA



🗛 Dan Grimmer

# Ely Area Capacity Enhancement (EACE)





Strategic director of Transport East, Andrew Summers outlined the body's main aims centred around supporting upgrades to the east/west corridor out of Felixstowe towards the Midlands. These include improving the A14 in Suffolk and sorting out the rail junctions at Haughley and Ely to improve the system's freight capacity.

ied by MPs as a "bottleneck" in the region's railway

KEEP CROSSING CLEAR



### **Cambridge South**



- New four platform station to serve biomedical campus & Addenbrooke's Hospital
- Services to London Liverpool Street and King's Cross (WAML & ECML)
- Designed station based on anticipated demand for 2043
- TWAO submitted to the DfT decision expected late 2022
- Expected completion: 2025

# Cambridge re-signalling

- Upgrading signalling system replacing over 700 assets, some over 50 years old
- £194m investment will improve reliability
- Closing 3 signal boxes control moves to Cambridge
- Upgrading 7 level crossings to full barrier
- TWAO for temporary land purchase submitted August 2022

#### NetworkRail **Cambridge Re-signalling Relock & Recontrol project** The project (C3R for short) is a proposal to renew the signalling systems in and around the Cambridge area and deliver a modern signalling system to improve efficiency and reliability. Trains to Croxton Kings Lynn This section of railway is not part of the re-signalling works Trains to Trains to Norwich Peterboroual Bury St Kennett Edmunds Elmswell Dimmocks Cote Waterbeac Thurston Waterbeach Dullingham Milton Fen Dullingham **Cambridge North** Six Mile Bottom Cambridge Shelford Whittlesford Pway Foxtor Great Chesterford Shepret Meldreth Road Audley End Station 0 Level Crossing Upgrade Newport Meldreth Resignating works

The C3R proposals cover an area which includes 125 miles of track, from Meldreth and Elsenham to the south, through Cambridge, up to Ely to the north and Thurston to the east. There is also the Croxton level crossing to the east on the other cross country line to Norwich.

Liverpool Street

Kings Cross

# Cambridge re-signalling: TWAO

- Local negotiations through private treaties are being discussed with the land owners at each level crossing site
- The TWAO application is to facilitate the land acquisition only if the local negotiations fall through
- The Secretary of State for Transport will review any objections and announce if a Public Inquiry will be held
- Upgrades to level crossings will be facilitated with the county councils and Office for Rail and Road (ORR).
- Signalling commissioning planned from Christmas 2023





# **Other projects**



- Swing bridges on Wherry Lines work has started; closures this autumn and next spring.
- Liverpool Street station roof replacing the roof, starting in 2023
- New station at Beaulieu Park, Chelmsford Last stage of planning permission granted; detailed design work ahead of construction early 2023
- Next stage of Elizabeth line opening on 06 November. Shenfield to Reading and Heathrow Airport with change at Whitechapel (Full integration May 2023). Through services from Abbey Wood.

# Upcoming work and closures





Start of closure	Line re-opens	What we're doing
Sunday 30 October 2022	Monday 31 October 2022	Cambridge re-signalling prep work between Cambridge and Cambridge North
Sunday 27 November 2022	Monday 28 November 2022	Multiple work including re- signalling prep, points maintenance, examining structures between Cambridge and Audley End/Royston
Sunday 25 December 2022	Tuesday 27 December 2022	Cambridge re-signalling prep between Waterbeach and Royston/Audley End via Cambridge



# Questions?

OFFICIAL

Charles Baker, Senior Public Affairs Manager – Anglia route Charles.baker@networkrail.co.uk